

## **Crime Risk Report for:**

8119 West Farragut Avenue Chicago, IL 60656

Latitude: 41.97434

Longitude: -87.830015



# Crime Risk Report for: 8119 West Farragut Avenue, Chicago, IL 60656

### **Neighborhood Crime Data**



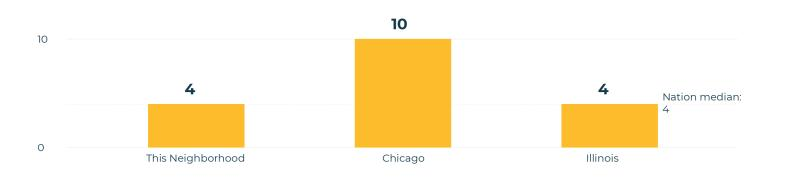
NEIGHBORHOOD ANNUAL CRIMES			
	VIOLENT	PROPERTY	TOTAL
Number of Crimes	23	110	133
Crime Rate (per 1000 residents)	3.98	19.03	23.01

### **Neighborhood Violent Crime**



VIOLENT CRIME INDEX BY TYPE				
MURDER INDEX	RAPE INDEX	ROBBERY INDEX	ASSAULT INDEX	
14	37	30	41	
(100 is Safest)	(100 is Safest)	(100 is Safest)	(100 is Safest)	

## Violent Crime Comparison (per 1,000 residents)





## Crime Risk Report for: 8119 West Farragut Avenue, Chicago, IL 60656

### My Chances of Becoming a Victim of a Violent Crime

1 IN 251

in this Neighborhood

1 IN 99

in Chicago

1 IN 247

in Illinois

#### **United States Violent Crimes**

POPULATION: 325,719,178

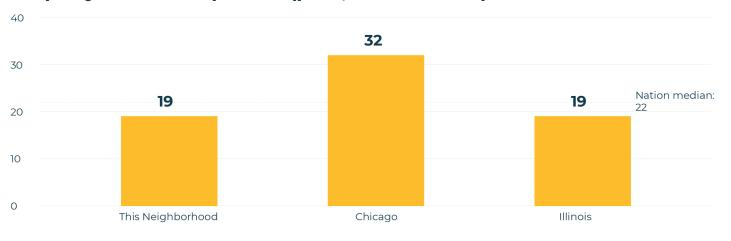
	MURDER	RAPE	ROBBERY	ASSAULT
Report Total	16,214	139,380	282,061	807,410
Rate per 1,000	0.05	0.43	0.86	2.47

### **Neighborhood Property Crime**

PROPERTY CRIME INDEX	
49	
(100 is Safest)	
Safer than 49% of U.S. neighborhoods.	

PROPERTY CRIME INDEX BY TYPE			
BURGLARY INDEX	THEFT INDEX	MOTOR VEHICLE THEFT INDEX	
83	44	75	
(100 is Safest)	(100 is Safest)	(100 is Safest)	

## **Property Crime Comparison (per 1,000 residents)**





## Crime Risk Report for: 8119 West Farragut Avenue, Chicago, IL 60656

### My Chances of Becoming a Victim of a Property Crime

1 IN 53

in this Neighborhood

1 IN 31

in Chicago

1 IN 52

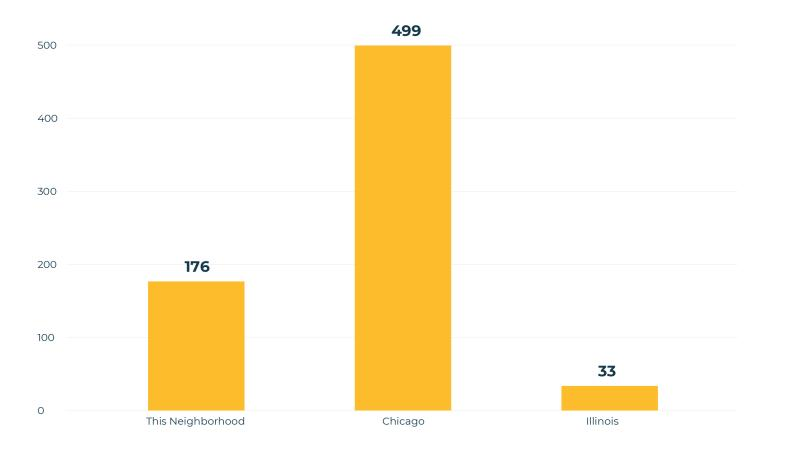
in Illinois

#### **United States Property Crimes**

POPULATION: 329,000,000

	BURGLARY	THEFT	MOTOR VEHICLE THEFT
Report Total	1,230,149	5,217,055	748,841
Rate per 1,000	3.76	15.95	2.29

### **Crime Per Square Mile**





#### Crime

Our Crime Analytics use hundreds of sophisticated spatial algorithms to process 9 million+ reported crimes into nationally comparable crime data of unprecedented accuracy, with complete coverage for every neighborhood and address in America.

## **How You Can Use Crime Analytics:**

- Investing or lending: violent crime risk is the #1 cause of low property values in urban neighborhoods
- Know crime risk for every address/neighborhood
- Easily compare crime across neighborhoods with comparable crime scoring
- Unlock crime trends and forecasts to see if any location is declining or rising

#### What's Unique About Our Crime?

- Crime risk scores for each type of crime in every neighborhood: Murder, rape, robbery, assault, burglary, theft, and motor vehicle theft
- Up to 90% accurate neighborhood crime risk scoring
- Seamless 100% U.S. coverage. Enter an address, get a full crime report

